



National Climate Outlook Forum (NCOF) IX

2019 Wet Season

8

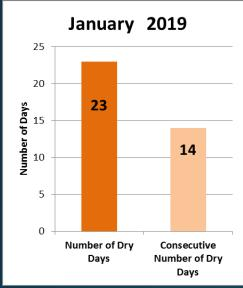
Hurricane Seasons Outlook

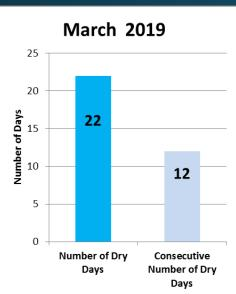
Presenter:

Climatologist Kenneth Kerr

Snapshot of 2019 Dry Season

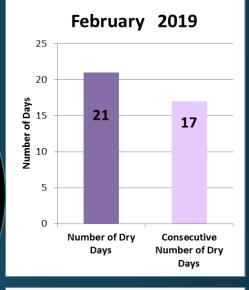
Number of Dry Days & Consecutive Dry Days



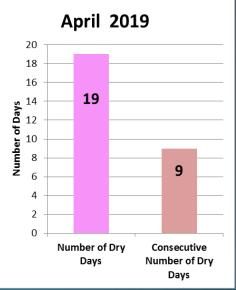




May 2019 Rainfall
=
31.2 mm
or
25% of Average



Bush fires have elevated flood risk for flood prone areas



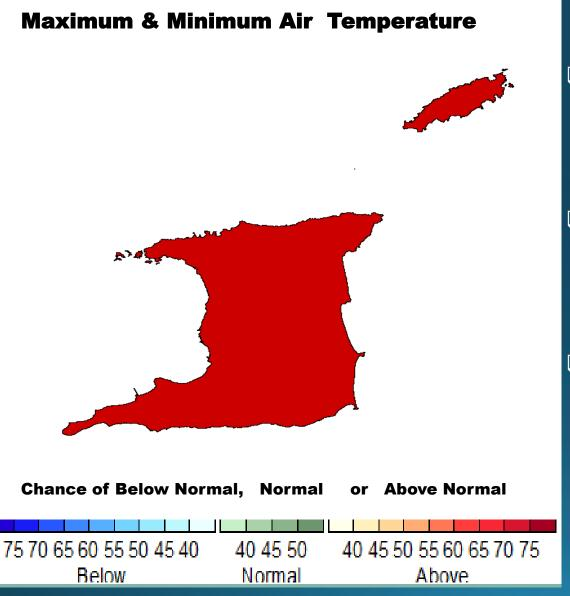
2019 Wet Season & Hurricane Season Forecasts

"Be Weather Ready" &

"Climate Smart"

"Use Met Service Forecasts"

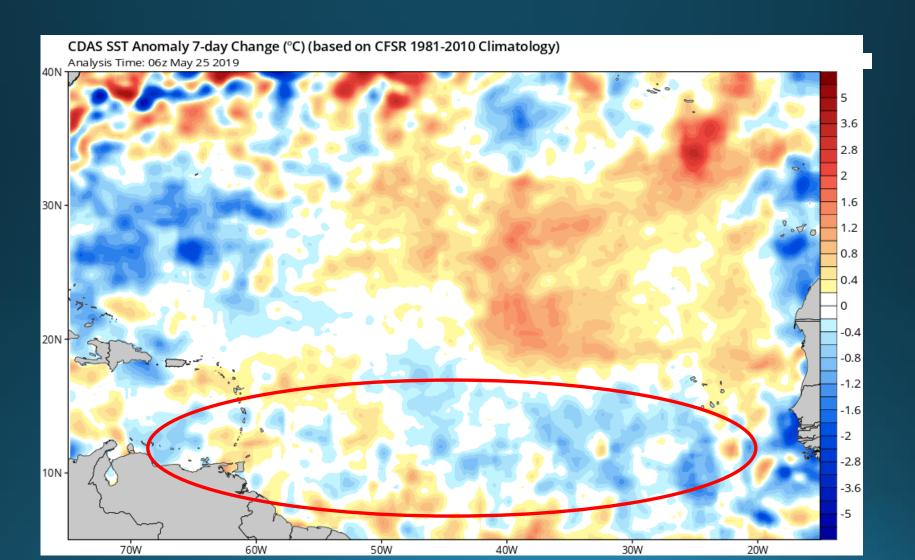
Wet Season 2019 Temperature Forecast



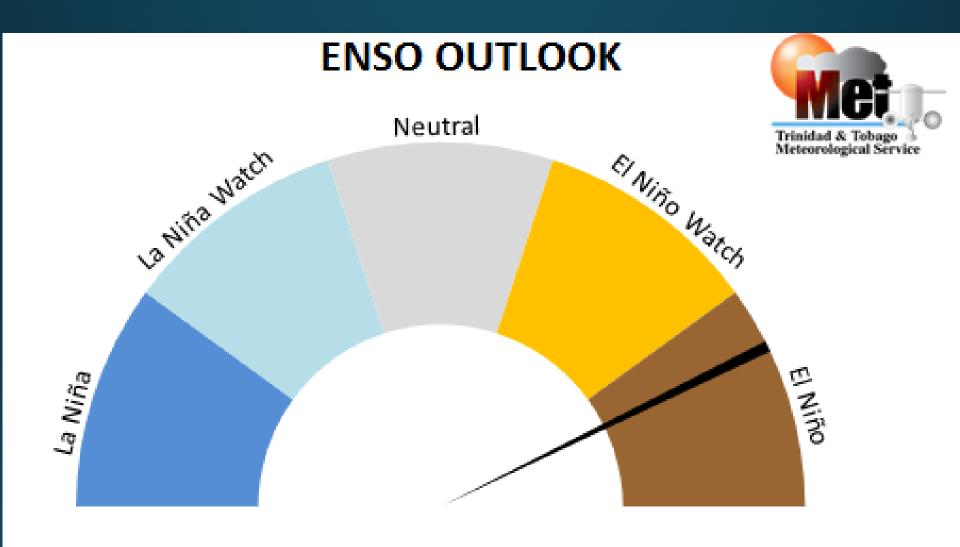
- Warmer than usual days and nights are likely to persist
- □ 72% chance for above average max & min temperatures
- ☐ Concerns for shortduration hot spells & hot days is heightened for August to October

So What Is Driving Our Climate Right Now?

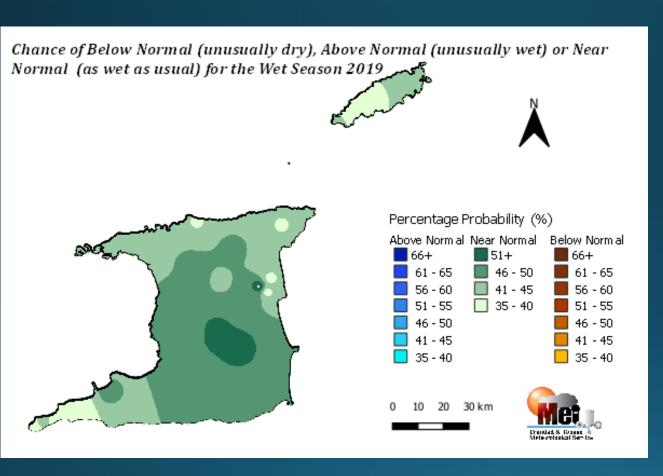
Mixture of cooler / warmer than average waters around T&T



Also Much Warmer Than Usual Waters (El Niño) in Central & Eastern Pacific Ocean

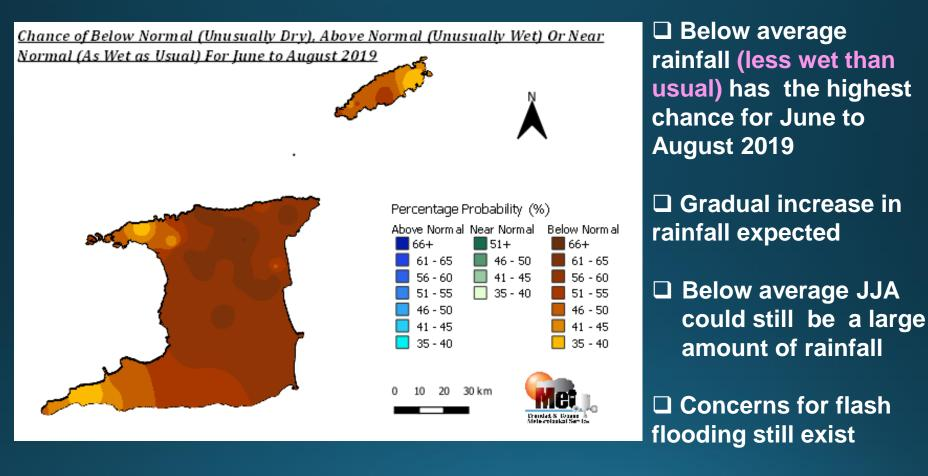


Overall Wet Season Rainfall Outlook



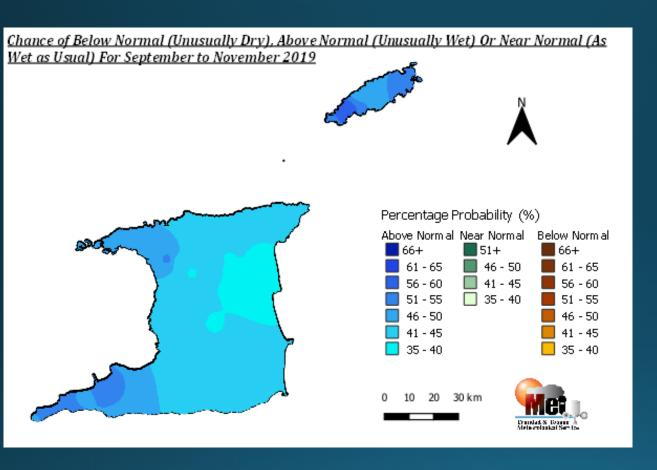
- Near average rainfall has highest chance of occurring
- □ National wetseason average= 1643 mm T/dad= 1408 mm T/go
- ☐ Usual number of extreme wet spells expected

Early Wet Season (June to August)



Brown Colours = Less Wet Than Usual (below average)

Late Wet Season (September to November)

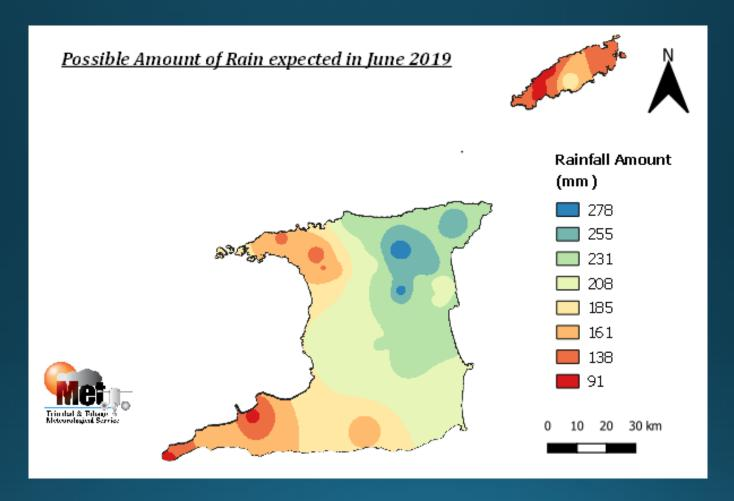


- □ Wetter than usual conditions (much more rainfall than usual) has highest chance of occurring during SON
- Above average rainfall expected

☐ Elevated concerns for flooding

Blue Colours = Wetter Than Usual (above average)

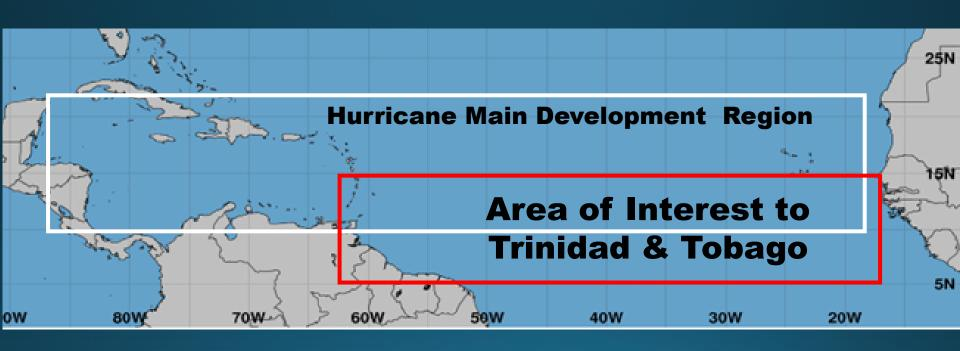
Possible Rainfall Totals For June 2019



Likely rainfall totals for June range from 91 mm to 278 mm

June average rainfall ranges between 150 mm and 360 mm

Hurricane Season Prediction For Area of Interest To Trinidad & Tobago

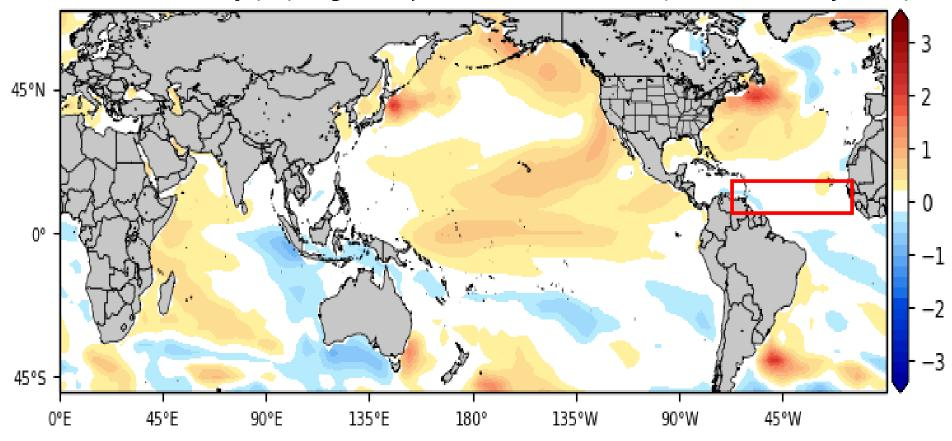


Hurricane Season Prediction For Area of Interest To Trinidad & Tobago

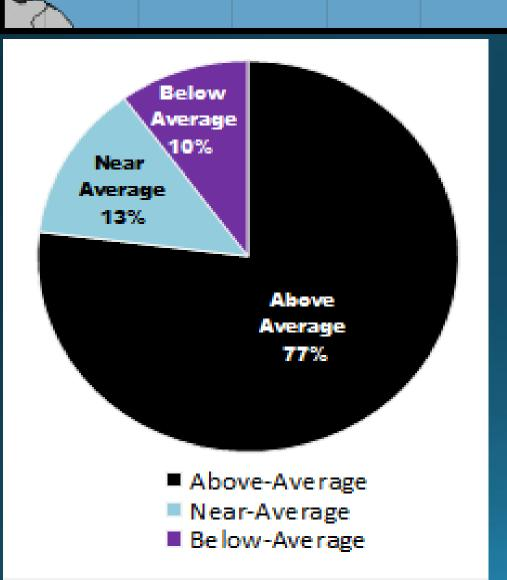


Near to Below Average Waters Forecasted For Waters East Of T&T

NMME SST Anomaly (°C) August-September-October 2019 (Init: 00Z 08 May 2019)



Area of Interest for Trinidad and Tobago



Range of Predicted Named Storms	3-6
Most Likely Number	4
Range of Predicted Hurricanes	1-2
Most Likely Number	1

MSD 2019 Forecasts:

77% chance for an Above-Average Season

13% chance for a Near-Average Season

10% chance of a Below-Normal Season

Key Messages



Below-average rainfall likely during JJA



Above-average rainfall likely during SON



Warmer than average day and night temperatures likely



Flash flood potential is still high



Above-average tropical cyclone activity is likely in the area of interest for Trinidad and Tobago

Key Messages

Dangerous and severe weather are always possible, no matter the forecast

Disasters don't plan ahead!

You can!

Take early action now!

Prepare to reduce impacts!

Takes only:

- One major flood
- One tropical cyclone

To make the season an active one

Stay connected to the Met Office to be weather ready and climate smart







National Climate Outlook Forum (NCOF) IX



METEOROLOGICAL SERVICES DIVISION

Piarco International Airport

FACSIMILE NO.: 1-868-669-4009

TELEPHONE NOS.: (868) 669-5465/3964

WEBSITE: www.metoffice.gov.tt EMAIL: dirmet@metoffice.gov.tt

CONNECT WITH US

Trinidad and Tobago Meteorological Service

@TTMetService

TTmetservice

Trinidad and Tobago Meteorological
Service

t www.TTmetservice.tumblr.com

DOWNLOAD OUR MOBILE APP

TT Met Office

TT Met Office